



## Aerosols in Future Reanalysis Products from the GMAO

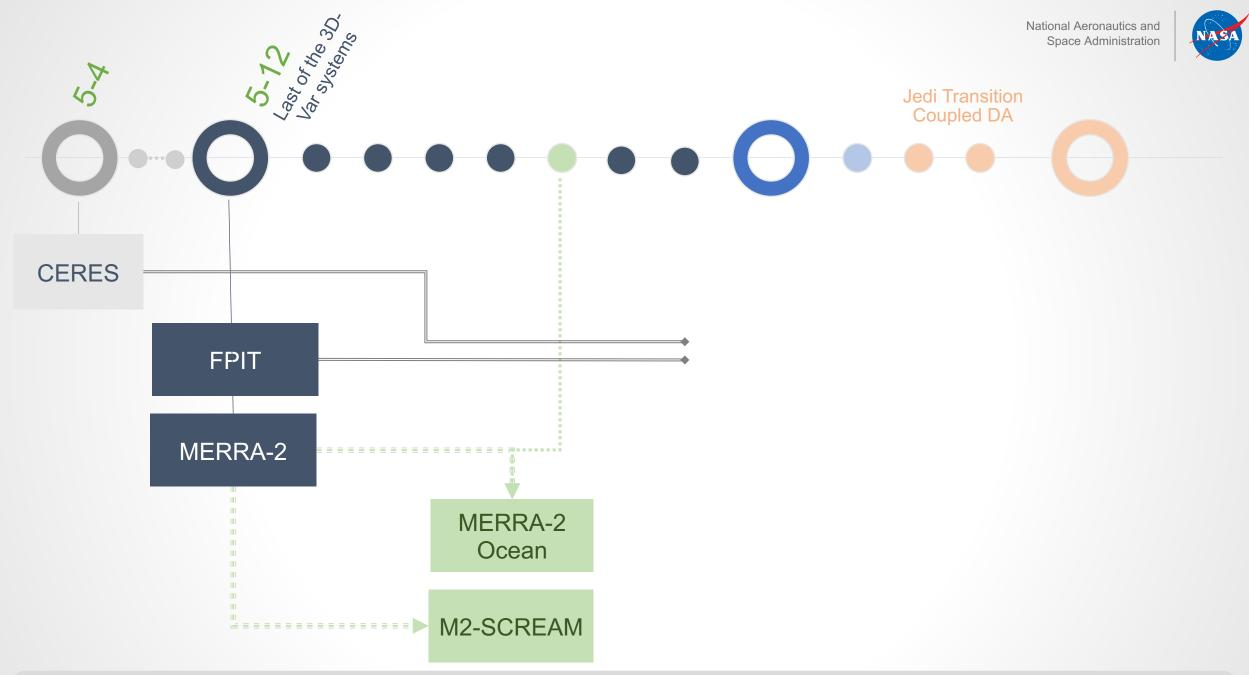
Allie Collow (UMBC/NASA GMAO)

GMAO Reanalysis Group: Amal El Akkraoui, Rob Lucchesi

GMAO and 614 Aerosol Group: Arlindo da Silva, Pete Colarco, Virginie Buchard, Patricia Castellanos, Sampa Das, Ravi Gavindaraju

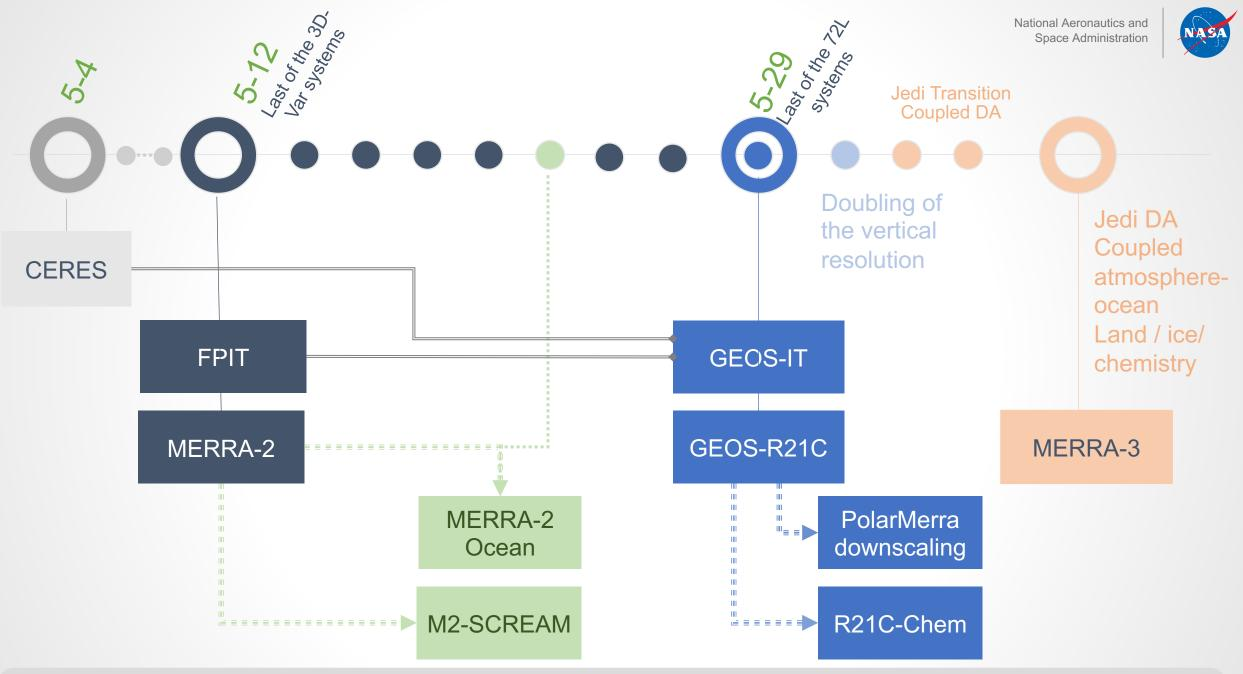


















#### FPIT

# guration onfi $\mathbf{O}$ Meteorologica

GMAU

Atmosphere 50km, L72 (C180,L72) 3DVar / Clear-sky GEOSadas-5.12 2000-onwards MERRA-2 Obs (no MLS)

#### GEOS-IT

Atmosphere 50km, L72 (C180,L72) 3DVar / Clear-sky GEOSadas-5.29 – NLv3 1998-onwards New/reprocessed (No MLS, No OMPS-LP) Updated Aerosols + CEDS emissions (GOCART)

- Upgraded model & observing system.
- Target: Instrument teams + CERES.

#### MERRA-2

Atmosphere 50km, L72 (C180,L72) 3DVar / Clear-sky GEOSadas-5.12 1980-onwards MERRA-2 Obs Precip Correction

#### GEOS-R21C

Atmosphere 25km, L72 (C360,L72) Hybrid 4DEnVar / All-sky GEOSadas-5.29\* – NLv3 2000-2025+ New/reprocessed Updated Aerosols and emissions (GOCART-2G) OSTIA Reanalysis for SST/SIC BC Precip Correction (IMERG)

 Upgraded model, DA, observing system, and horizontal resolution





#### **FPIT**

Atmosphere

50km, L72 (C180, L72)

2000-onwards

Species: Dust, Sea Salt, Sulfates, Carbonaceous Emissions: HFED, QFED, EDGAR/AeroCom Observing System: MODIS, AERONET (before

#### MERRA-2

Atmosphere

Species: Dust, Sea Salt, Sulfates, Carbonaceous Emissions: HFED, QFED, EDGAR, AeroCom Observing System: AVHRR, MISR, MODIS, AERONET (before 2015)

#### **GEOS-IT**

Atmosphere 50km, L72 (C180, L72) 1998-onwards

Species: + Nitrates Emissions: HFED, QFED, CEDS Observing System: AVHRR, MODIS, AERONET, [VIIRS]

#### GEOS-R21C

Atmosphere 25km, L72 (C360, L72) 2000-2025+

Species: + Nitrates and Brown Carbon Emissions: HFED, QFED, CEDS Observing System: AVHRR, MODIS, AERONET, [VIIRS], [Geostationary]

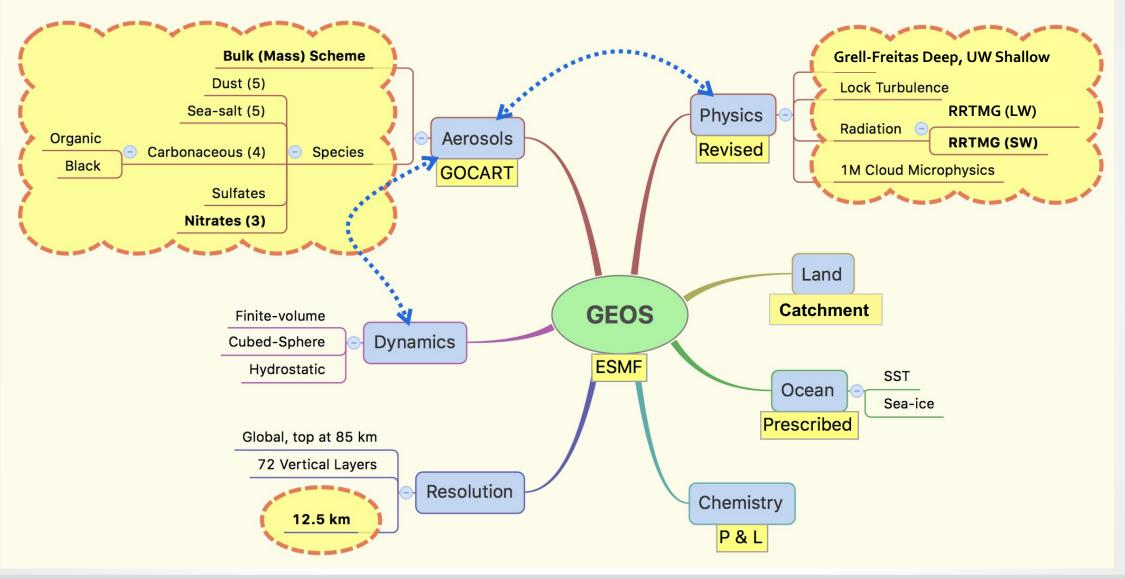




National Aeronautics and Space Administration

## NASA

#### **GEOS-IT Model Configuration**

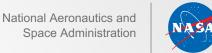




**Global Modeling and Assimilation Office** gmao.gsfc.nasa.gov

**GMAO** 

## GOCART Aerosol Module and Goddard Aerosol Assimilation System (GAAS)



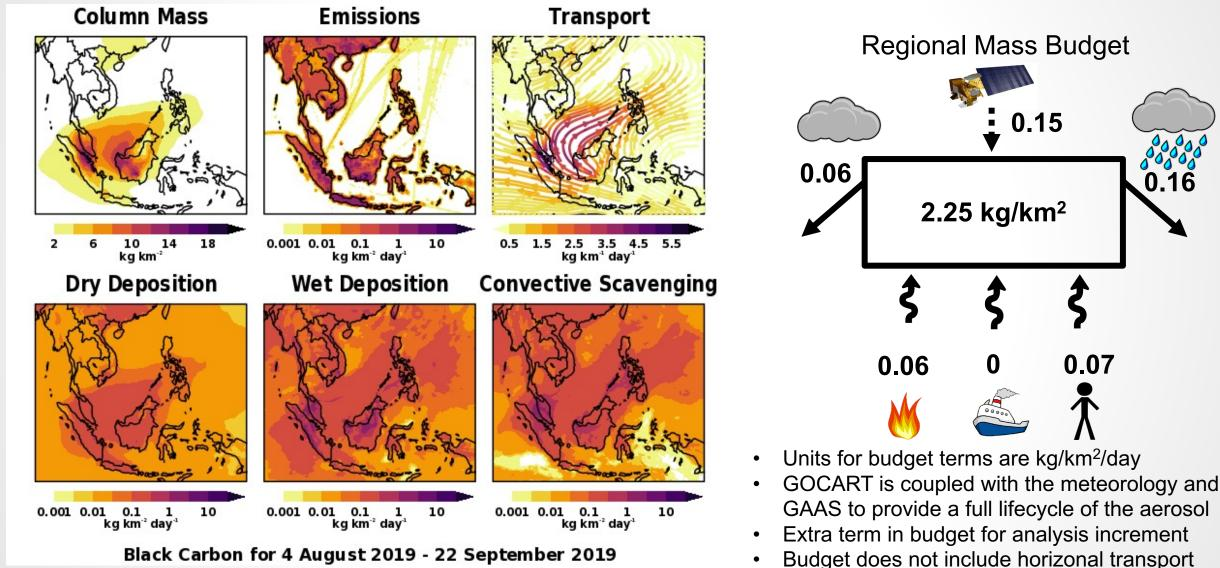
#### adius. Dust radius Sea salt hydrophobic Organic Carbon hydrophilic hydrophobic Black Carbon hydrophilic Sulfate fine Nitrate coarse - dust oarse - sea salt Mass

- GOCART treats the sources, sinks, and chemistry of the aerosol tracers
- Transport based on GEOS meteorology
- Dust and sea salt emissions parameterized based on wind
- Carbon, sulfate, and nitrate have anthropogenic and natural sources
- Loss processes = sedimentation, dry deposition, large scale wet removal, convective scavenging
- AOD at 550 nm is assimilated through GAAS every 3 hours
- Aerosol mass is prognostic
- Optical properties (mass extinction coefficient, SSA, Angstrom exponent) determined through look up table as a function of RH and wavelength
- Optics primarily from OPAC (Hess et al., 1998)

Randles, C. A., and Coauthors, 2017: The MERRA-2 Aerosol Reanalysis, 1980 Onward. Part I: System Description and Data Assimilation Evaluation. *J. Climate*, **30**, 6823–6850, https://doi.org/10.1175/JCLI-D-16-0609.1.



**Aerosol Lifecycle Example: Black carbon over the Maritime Continent** 





6

National Aeronautics and Space Administration

Global Modeling and Assimilation Office mao.gsfc.nasa.gov

## **Aerosol Emissions for GEOS-IT**

National Aeronautics and Space Administration



*Different from FPIT/ MERRA-2						
Emission Type	Species	Source	Temporal Resolution	Spatial Resolution		
Anthropogenic (+ ship and aircraft)	OC, BC, SO2, SO4, NH3	CEDS (Hoesly et al., 2018)	monthly (Onset-2019) 2020->NRT is a repetition of 2019	0.5, downscaled to 0.15625		
Biomass Burning	OC/BrC, BC, SO2, NH3	HFED (Randles et al., 2016)	Monthly (Onset-early 2000)	0.25 x 0.3125		
		QFED v2.5r1 (Darmenov and da Silva, 2015)	Daily (Persisted from prior day for NRT)	0.1		
Volcanic	SO2	Carn et al. 2017	Daily Eruptive (Onset- 2021)	Point-sources		
			Daily Outgassing			
Dust	DU	Wind driven (Ginoux et al., 2001)	Model	0.5 x 0.625		
Sea Salt	SS	Wind driven	Model	0.5 x 0.625		
Precursor Gases	H2O2, OH, NO3	MERRA-2 GMI	Monthly	0.5 x 0.625		







## **Aerosol Observing System for GEOS-IT**

Data Product	Time Period		
AVHRR NNR	Onset - 20020801_00z	Ocean Only	
MODIS Collection 6.1	20000301-> (Terra)	Gridded to 10km	
NNR	20020801-> (Aqua)		
AERONET v3 Level 2	19990101-> NRT production	Land Station AOD	
AERONET v3 Level 1.5	NRT production ->	Land Station AOD	

Differences from MERRA-2 and FP-IT: No longer using MISR; AERONET now available for NRT production

How will R21C differ?

- Non-historical period will use MODIS from MODAPs, not LANCE
- Possible inclusion of VIIRS observations (if pre-processing is complete prior to the onset of production)

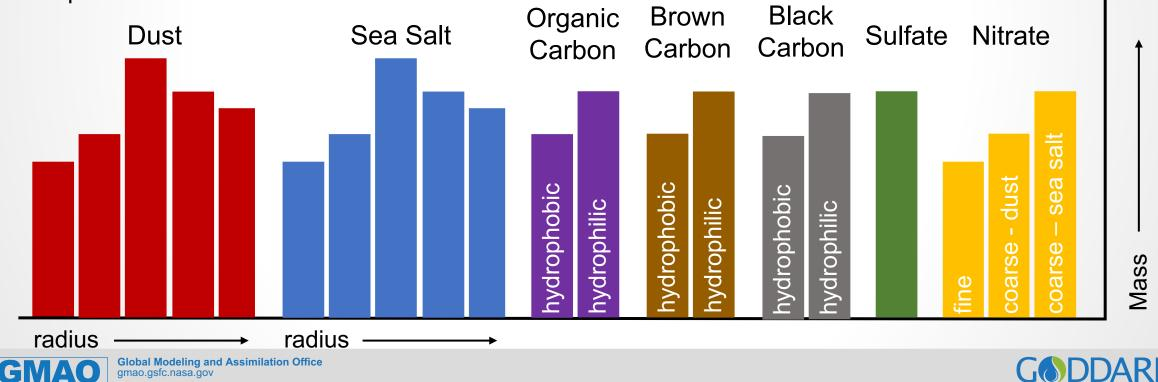




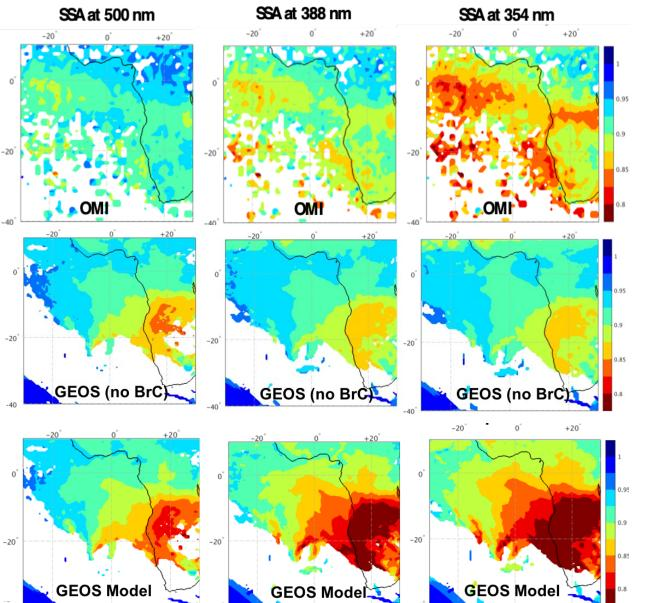




- A refactoring of the source code to allow for future development, reduce inefficiencies
- Complemented by science updates
  - Introduction of brown carbon and secondary organic aerosol (SOA)
  - Optics table for brown carbon differs from organic carbon for wavelengths smaller than 550 nm
  - Re-scaling of organic aerosol to organic carbon ratio for biomass burning emissions
  - SOA from biogenic sources has precursor gases of isoprene and monoterpene emissions calculated online as a function of light and temperature using the Model of Emissions of Gases and Aerosols from Nature (MEGAN) version 2.1
- Anticipated to be used for R21C







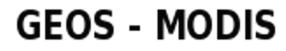
## **Benefits of Brown Carbon**

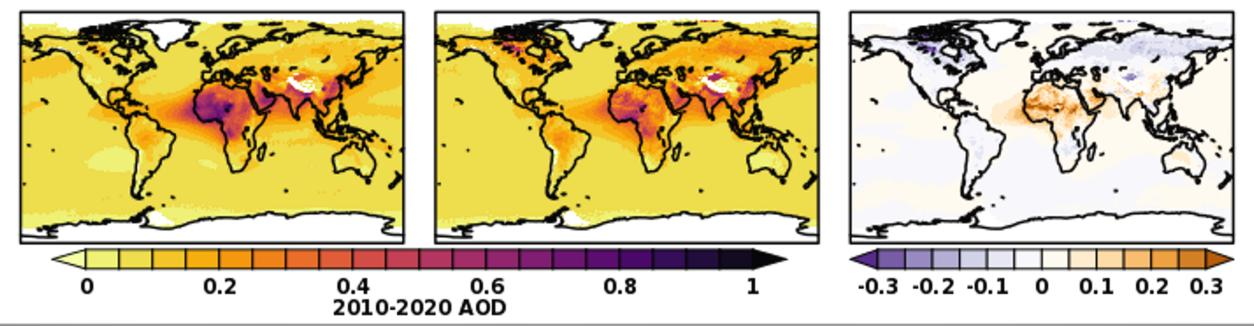
- Anthropogenic organic carbon has different optical properties from organic carbon emitted through biomass burning
- The figure on the left gives us a glimpse of the current state of the GEOS model (with and without BrC inclusion) with respect to the spectral contrast in OMI (onboard Aura satellite) retrieved aerosol absorption (or Single Scattering Albedo, SSA).
- The differences in SSA distribution and magnitudes partly demonstrate the motivation for our present work as we focus on regions dominated by biomass burning aerosols.
- To this end field observations, e.g. during ORACLES (over southern African BB outflow region), FIREX-AQ (over northwestern and southeastern US) can help us understand and fill the gap between the model and satellite observations.

## **Benchmarking our Current Modeling Capabilities**

GEOS

## MODIS (Aqua)



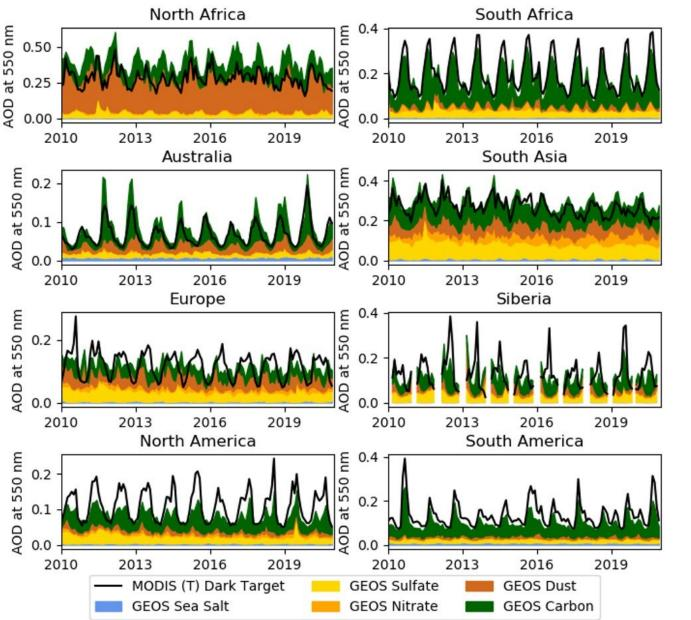


- 10+ year model run constrained to MERRA-2 meteorology
- No observational constraint for aerosols
- MODIS is an independent observation
- What should future development focus on?
- Overestimated AOD in North Africa linked to excessive dust
- Seasonal underestimation in the Americas, Siberia due to deficiencies in carbon









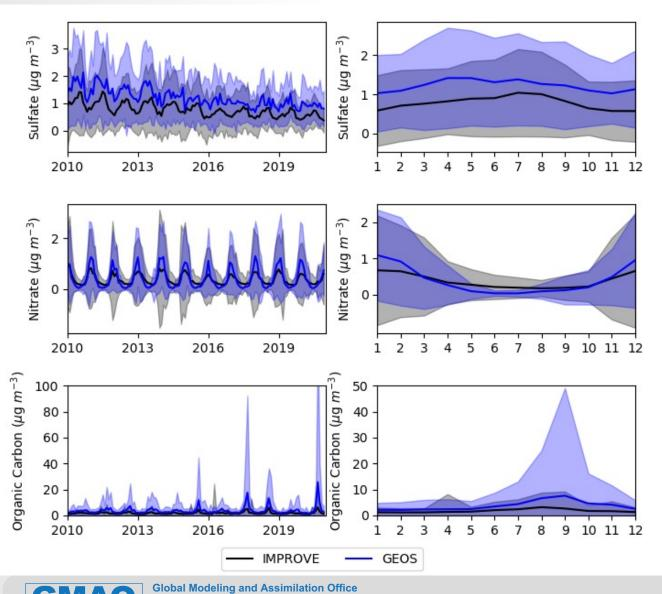
## **Timeseries of AOD**

- No AOD Assimilation
- GEOS generally captures the seasonal cycle of AOD around the globe
- Good agreement in South Africa, Australia, South Asia
- Overestimate of dust (North Africa) and underestimate of smoke (Siberia, Americas)
- Europe warrants further evaluation



G

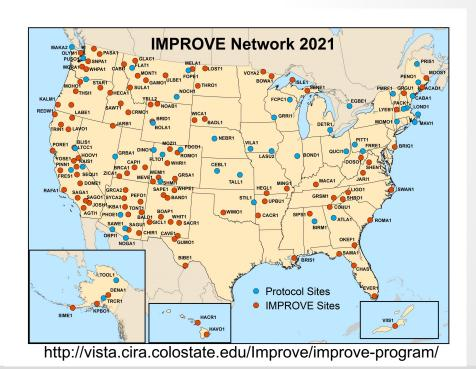
## **Surface Aerosol Concentration in the United States**



G

gmao.gsfc.nasa.gov

- No AOD Assimilation
- IMPROVE is a collection of air quality sites, typically located in National Parks
- Shading is +/- 1 standard deviation
- GEOS has too much aerosol mass; amplified seasonal cycle for nitrate



GODDARD EARTH SCIENCES



## **Summary**

- GMAO is currently working on configuring two retrospective products: GEOS-IT and R21C
- Aerosols will be constrained in both products using AOD at 550 nm from AERONET and MODIS
- GEOS-IT will have 6 aerosol species while R21C will have seven (+ brown carbon)
- Sources and sinks of aerosols are controlled by GOCART, transport is coupled to meteorology
- Current aerosol configuration performs well however work is needed to reduce African dust and increase extinction from biomass burning aerosol

## **Ongoing Development**

- Work is underway to assimilate AOD from additional satellites GOES, Himawari, and VIIRS
- Leveraging progress made in the JCSDA-Joint Effort for Data Assimilation Integration (JEDI) framework, the GMAO is working on transitioning its aerosol data assimilation scheme to a hybrid ensemble-variational scheme, including observations of multi-wavelength AOD



