

EBAF Update



N. G. Loeb¹, D. R. Doelling¹, J. C. Wilkins², P. E. Mlynczak², S. Kato¹, F. G. Rose²

¹NASA Langley Research Center, Hampton, VA

²Science Systems and Support Services, Inc. (SSAI), Hampton, VA



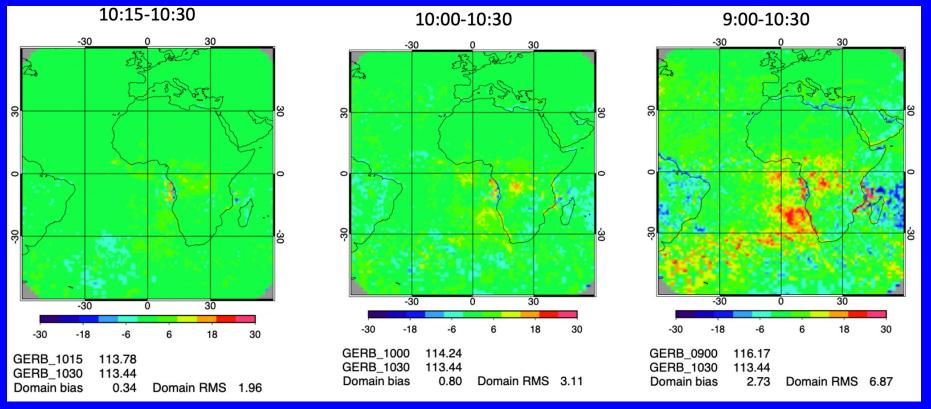
CERES Science Team Meeting, October 12-14, 2021 Virtual Meeting

Introduction

- Current version of EBAF (Ed4.1) uses Terra-Only for 03/2000-06/2002 and Terra+Aqua for 07/2002 onwards.
- An update to EBAF prior to Edition 5 is necessary in order to account for:
 - 1) Changes in Terra and Aqua MLTs.
 - 2) Artifacts and discontinuities in GEO cloud retrievals, which impact EBAF surface fluxes.
 - 3) Discontinuities with time in GEOS 5.4.1 meteorological inputs, which impact EBAF surface fluxes.
- New version will be called EBAF Ed4.2.
- **Timeline:** Reprocessing of input data needed for EBAF Ed4.2 will complete in June 2022. Anticipate public release of full (TOA & SFC) EBAF Ed4.2 during fall of 2022.

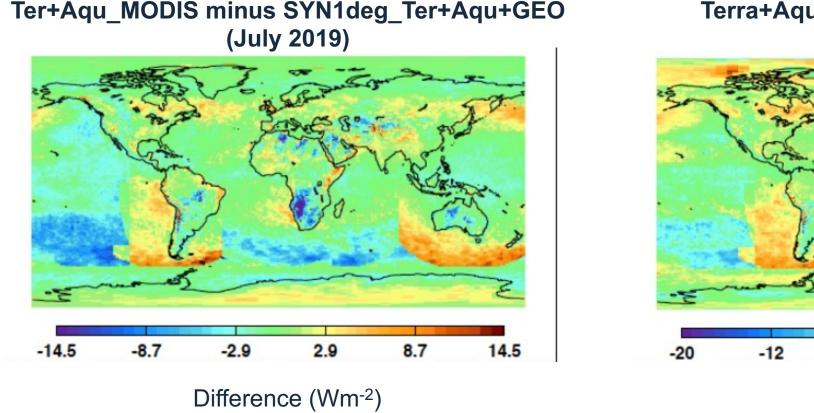
Impact of a Change in MLT on SW Reflected Solar Radiation

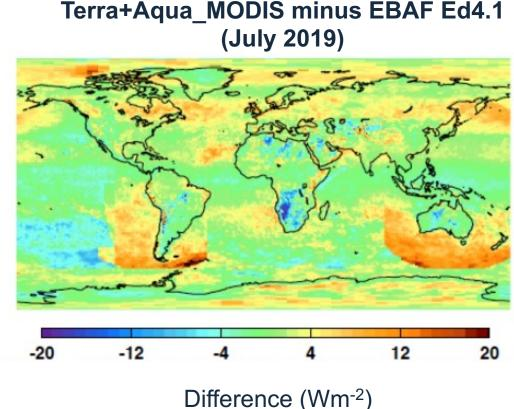
- Compare GERB SW TOA flux at 10:15 am, 10:00 am and 9:00 am vs 10:30 am
- Normalize each observation to a common 10:30 am solar geometry



- To avoid discontinuity in CERES record, MLT must remain within 15 min of 10:30 am for Terra and 1:35 pm for Aqua.
- EBAF will be reprocessed to ensure an MLT < 15 min by transitioning from Terra+Aqua to NOAA-20.

Downward LW Flux at Surface: Sensitivity to GEO Cloud Retrieval Artifacts (Computed DLW MODIS-Only minus Computed DLW MODIS+GEO)





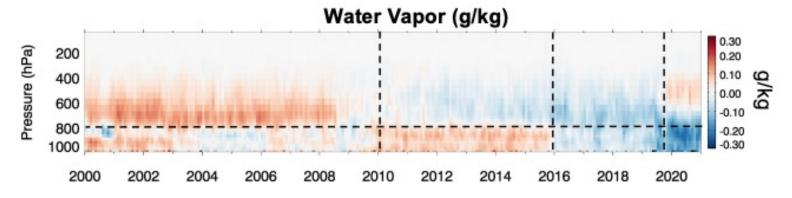
 The largest effects of GEO artifacts on surface downward longwave flux come from nighttime cloud optical thickness (and depend on GEO).

Discontinuities in GEOS 5.4.1 Water Vapor Profiles

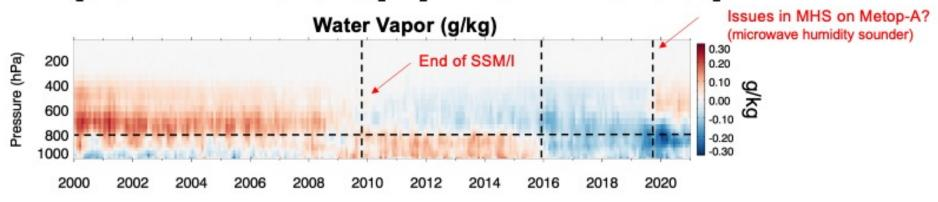
60S-60N Land+Ocean

Area weighted; climatology is obtained using 2003-2020

[G-5.4.1 WV Anomalies] – [MERRA-2 WV Anomalies]



[G-5.4.1 WV Anomalies] – [ERA-5 WV Anomalies]



- The differences between G541 and ERA5 are similar to those between G541 and MERRA-2.
- This implies that the differences are mainly driven by G541 problems.
- The discontinuities in G541 might be related to input observing data changes.

Planned Changes in EBAF Processing

1) Transition to NOAA-20:



Note: Climatology of Terra-Only and NOAA20-Only will be anchored to Terra+Aqua climatology using overlapping periods.

- 2) EBAF-Surface fluxes will be processed with MODIS/VIIRS imager cloud retrievals (no GEO).
- 3) EBAF-Surface fluxes will be re-calculated using MERRA-2 meteorological inputs.
 - MODIS/VIIRS imager cloud properties will not be reprocessed (based upon GEOS 5.4.1)

TOA Flux Changes

- 1) Diurnal correction bug fix near international dateline
- 2) Climatological adjustment of TOA fluxes during Terra-only time period using Terra+Aqua climatology
- 3) Compiler differences (P6 vs x86)
- 4) Sampling: Recovery of some of the missing GEO data in Ed4.1.

CERES EBAF Ed4.0 Empirical Diurnal Corrections

- Use daily SYN1deg & SSF1deg files for 07/2002 06/2015 to compute climatological monthly mean ratios of SYN1deg-to-SSF1deg sorted by:
 - 1) Month (1-12)
 - 2) Surface Type: Open ocean (No snow), Desert, Other.
 - 3) Diurnal Asymmetry Ratio (DAR):

```
DAR = \{[F^{SW}(morn)-F^{SW}(aft)]/12\}/F^{SW}(24h)
```

- Develop diurnal corrections for Terra SSF1deg, Aqua SSF1deg, and Terra-Aqua SSF1deg.

Application:

- Convert daily mean SSF1deg fluxes to diurnally corrected values ("SYN1deg-Like").
- Average diurnally corrected SSF1deg fluxes to monthly means.

Diurnal Asymmetry Ratio: Before and After Correction (October 2016) BEFORE AFTER EBAF(Terra&Aqua) – EBAF(Aqua) DAR fix EBAF(Terra&Aqua) – EBAF(Aqua) Ed4.1

- Problem was related to the way DAR was calculated (GMT vs local time)
- Also found there was a day of hourly GEO data missing over Him-8 domain (90-180E)


Terra-Only & NOAA20-Only Climatological Adjustment

- Terra-Only: Use 5-year overlap with Terra+Aqua (07/2002-06/2007) to anchor Terra-Only period (03/2000-06/2002) to Terra+Aqua.
- NOAA20-Only: Use 4-year overlap with Terra+Aqua (07/2018-06/2022) to anchor NOAA20-Only period (07/2022-onwards) to Terra+Aqua.

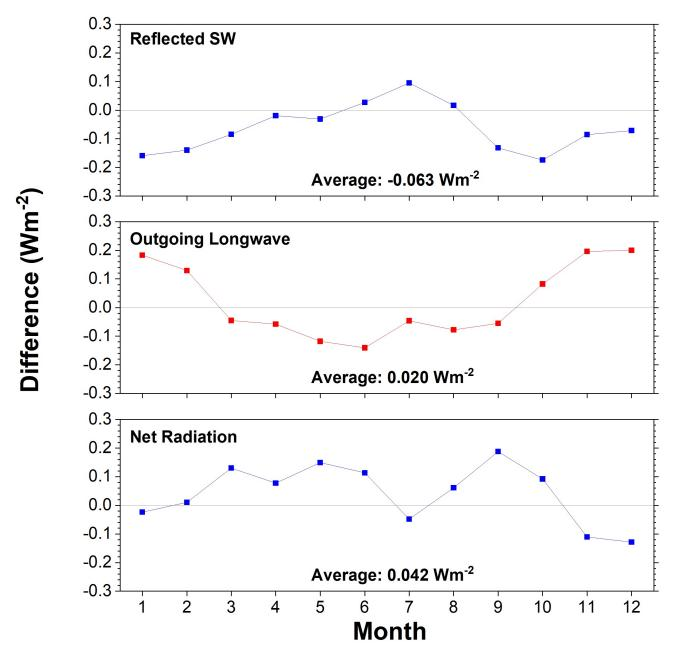
$$F'_{T}(\lambda, \phi; yr, mn) = F_{T}(\lambda, \phi; yr, mn) + \{\bar{F}_{TA}^{O}(\lambda, \phi; mn) - \bar{F}_{T}^{O}(\lambda, \phi; mn)\}$$
$$= F_{T}(\lambda, \phi; yr, mn) + \bar{\Delta}^{O}(\lambda, \phi; mn)$$

By definition: $\delta F_T'(\lambda, \phi; yr, mn) = \delta F_T(\lambda, \phi; yr, mn)$

 $F_T(\lambda,\phi;yr,mn)$ = Terra monthly regional mean flux $\overline{F}_T^O(\lambda,\phi;mn)$ = Terra climatological monthly regional mean flux for overlap period $\overline{F}_{TA}^O(\lambda,\phi;mn)$ = Terra+Aqua climatological monthly regional mean flux for overlap period $\delta F_T(\lambda,\phi;yr,mn)$ = Terra monthly regional mean flux anomaly



Change in Terra-Only TOA Fluxes Due to Climatological Adjustment $\bar{\Delta}^o$



Current Status of EBAF Ed4.2 TOA Fluxes

- Reprocessing of Terra for Terra-only period (March 2000 June 2002) is complete
- Reprocessing of Terra for 5-year overlap with Terra+Aqua (July 2002 June 2007) is complete
- Reprocessing of 20 years of Terra+Aqua (July 2002 June 2022) is in progress
- Reprocessing of N20 for 4-year overlap with Terra+Aqua (July 2018 June 2022) will start next month

Timeline:

- The last month of EBAF Ed4.1 will be June 2022, to be released in September
- EBAF Ed4.2 forward processing using only NOAA-20 will start with July 2022, likely in October.
- EBAF TOA-only will likely be available before full EBAF product (TOA & SFC)